

Northwest British Columbia, Canada Jaxon's First Test of a Series of Deeper Porphyry System Driven, High-Grade, Polymetallic Silver, Copper & Gold Deposits

1# Oldtime Adit

December 2020

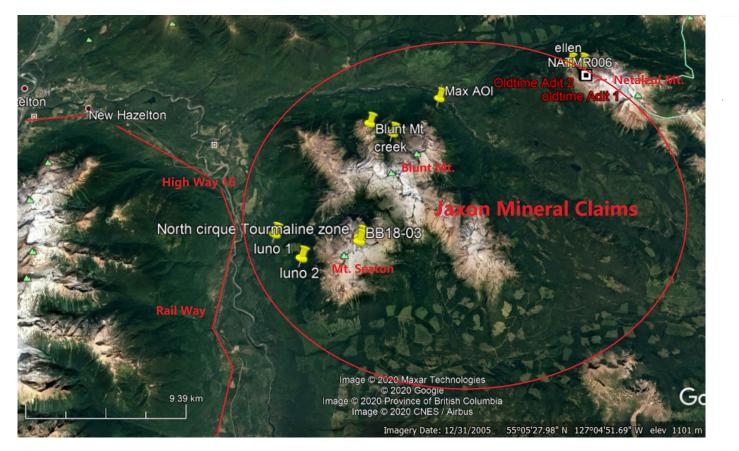
Cautionary Statement



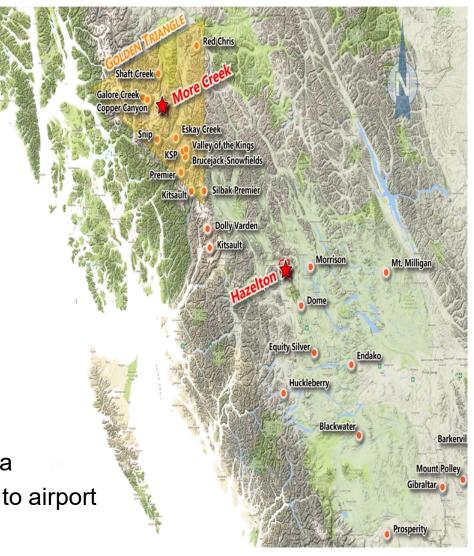
Investors are cautioned that, except for statements of historical fact, certain information contained in this document includes "forward-looking information", with respect to a performance expectation for Jaxon. Such forward-looking statements are based on current expectations, estimates and projections formulated using assumptions believed to be reasonable and involving a number of risks and uncertainties which could cause actual results to differ materially from those anticipated. Such factors include, without limitation, fluctuations in foreign exchange markets, the price of commodities in both the cash market and futures market, changes in legislation, taxation, controls and regulations of national and local governments and political and economic developments in Canada and other countries where Jaxon carries-out or may carry-out business in the future, the availability of future business opportunities and the ability to successfully integrate acquisitions or operational difficulties related to technical activities of mining and reclamation, the speculative nature of exploration and development of mineral deposits located, including risks in obtaining necessary licences and permits, reducing the quantity or grade of reserves, adverse changes in credit ratings, and the challenge of title. The Company does not undertake an obligation to update publicly or revise any forward-looking statements or information, whether as a result of new information, future events or otherwise, unless so required by applicable securities laws. Some of the results reported are historical and may not have been verified by the Company. All technical information in this presentation have been reviewed and approved by Yingting (Tony) Guo, P.Geo., a Qualified Person as defined by National Instrument 43-101

Hazelton Property – Accessible, Well-Developed Infrastructure, Mining Friendly Community





- Located 40 km northwest of Smithers, in northwestern BC, Canada
- Near all infrastructure 8 km to highway/railway and power, 50 km to airport
- Comprehensive service centre



Hazelton Portfolio – Four 100% Controlled Target Areas



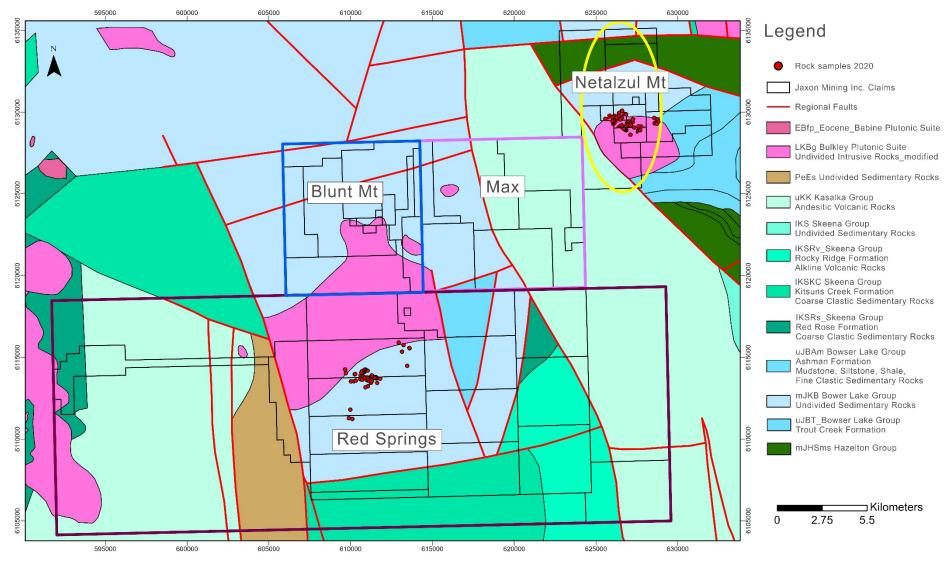
Hazelton property > 507 km² area has four defined target areas

Netalzul Mt: extensive, highgrade, Ag-Cu-Au-Zn-Pb in fault-controlled sulfide quartz vein epithermal mineralization driven by a Huckleberry type Cu porphyry system

Red Springs: drill ready Cu-Mo porphyry target, extensive mineralized, gold-bearing, tourmaline breccia zones/pipes

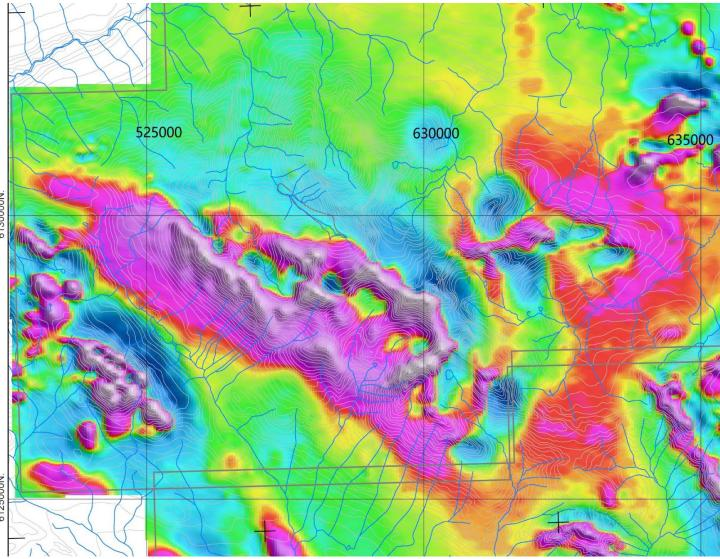
Max: high-grade Ag and polymetallic deposit

Blunt Mt: porphyry driven Cu-Mo target



Netalzul Mountain Historical High-Grade Polymetallic Mineralization Area





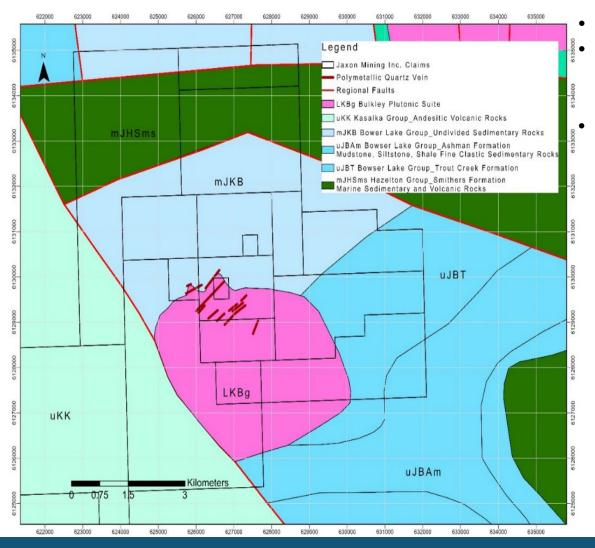
	Year	Owner/Operator	Work done	Assessment Report No.
	1969	Twin Peaks Mines Ltd.	Airborne geophysics	2663
	1972	Twin Peaks Mines Ltd. & Selco Mining Corp. Ltd.	Petrographic analysis	3969
	1985	Atna Resources Ltd. Tom Richards	Prospecting, silt sampling	13924
	1985	Atna Resources Ltd.	Geochemical works	15186
7	2010	Logan Miller-Tait	Prospecting and Geochemistry	32043
15	2012	Amarc Resources Ltd	Geochemical and Geophysical works	33499
	2013	Amarc Resources Ltd		34084

- Historically limited exploration with some artisanal mining activity
- Jaxon's property area has never been drill tested
- >20 km2 Late Cretaceous granite (Bulkley) Intrusion
- Historical high-grade polymetallic rock samples (NATMR006) reported in 2010: Ag >100g/t, Cu, Zn and Pb all >1%
- Strong magnetic anomalies (HDI 2012)

Netalzul Mountain 2020 High-Grade Discovery



Extremely High-Grade Silver Polymetallic and Large Porphyry Copper Deposit



Approximately 80 km² Netalzul Mountain, consolidated in 2020 Underlain by hornsfelsed sedimentary rock of Bowser Lake Group (mJKB and uJBT) and granodiorites of the Bulkley intrusive (LKBg)

Close fractured zones and shear zones with quartz sulfide veins are distributed throughout the intrusive. These shears and dykes trend northeast and dip steeply

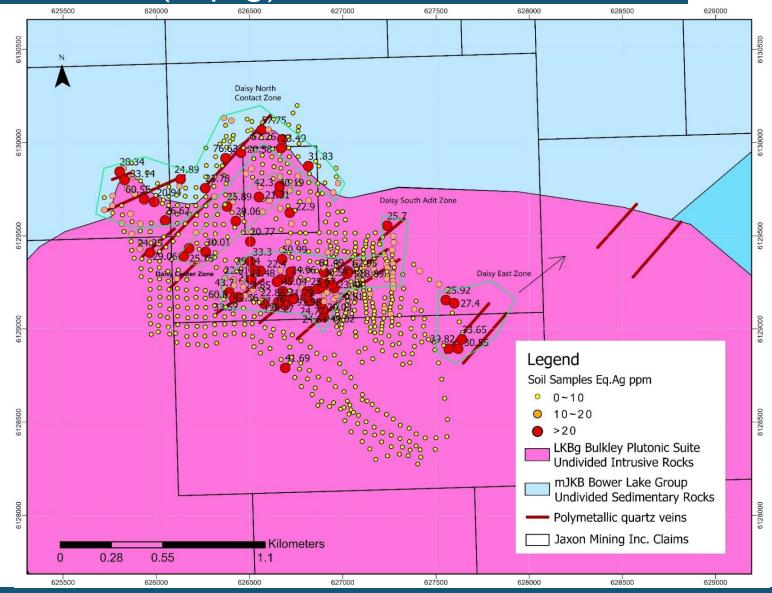


Four High-Grade Polymetallic Mineralization Zones Defined by Ag in Soil Anomalies (EqAg)

 50 m x 50 m grid, locally 25 m x 25 m at the Daisy South Adit Zone (artisanal workings area), 683 soil samples across the proposed sample stations.

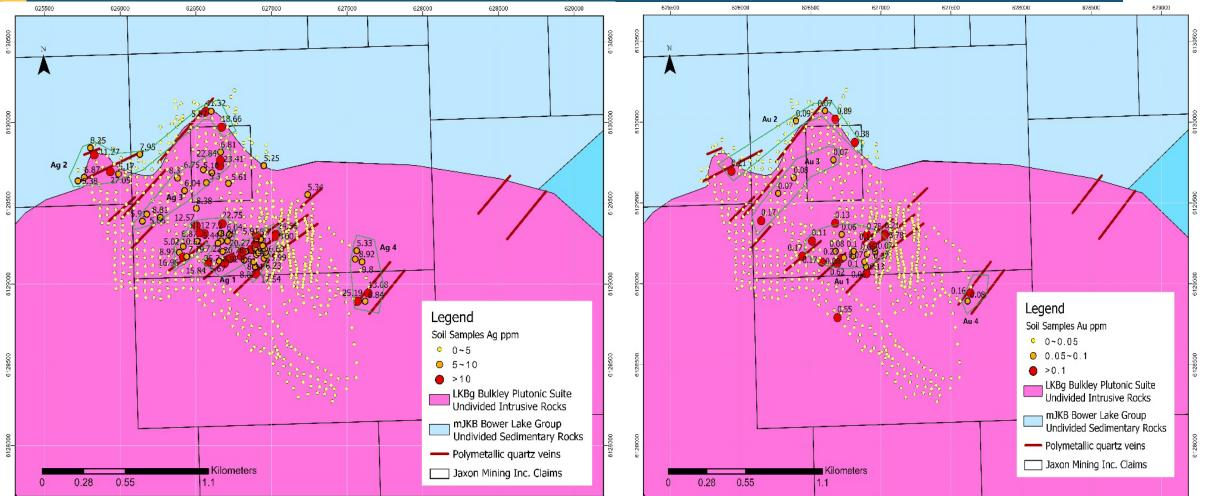
Four zones with anomalous (high) Ag, Au Cu, Mo, Pb and Zn in soils defined by both XRF and laboratory assay:

- Daisy North Contact Zone
- Daisy Centre Zone
- Daisy South Adit Zone
- Daisy East Zone



Four High-Grade Polymetallic Mineralization Zones Discovered by Soil Anomalies (Ag and Au)



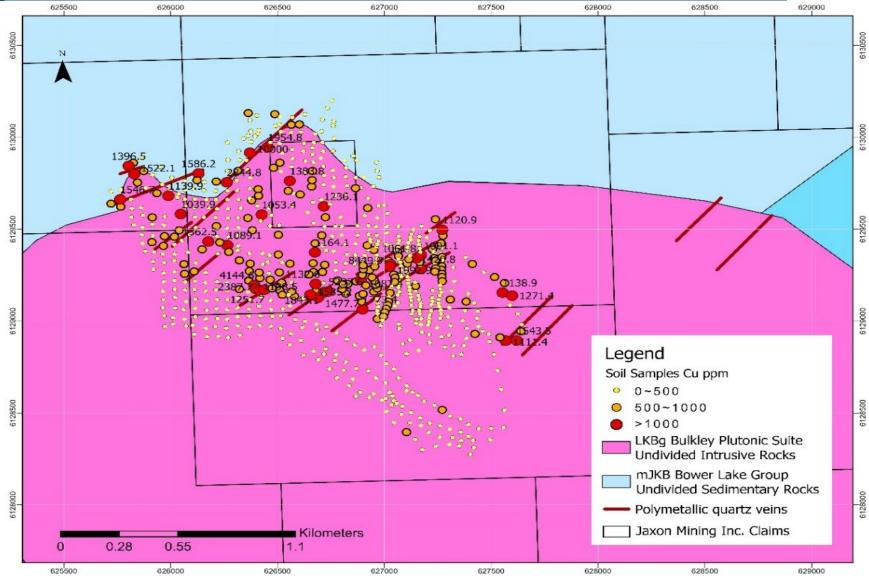


The highest Ag in soil anomaly is up to >100 g/t (Sample A0028584), accompanied by 8450 ppm Cu, 3.78 g/t Au and other polymetallic metals in the Daisy South Adit Zone area. 24 soil samples with Ag grades > 10 g/t and 10% soil samples with Ag grades > 5 g/t. Same pattern Au anomalies as Ag.

Four High-Grade Polymetallic Mineralization Zones Defined by Cu in Soil Anomalies



- Highest Cu in soil anomaly is up to >10,000 ppm (Sample A0028779) within the granite intrusion side of Daisy North Contact Zone area
- There are 5%, 24% and 45% of 683 soil samples with Cu grades greater than 1000 ppm, 500 ppm and 300 ppm, respectively.



Four High-Grade Polymetallic Mineralization Zones Defined by Rock Samples

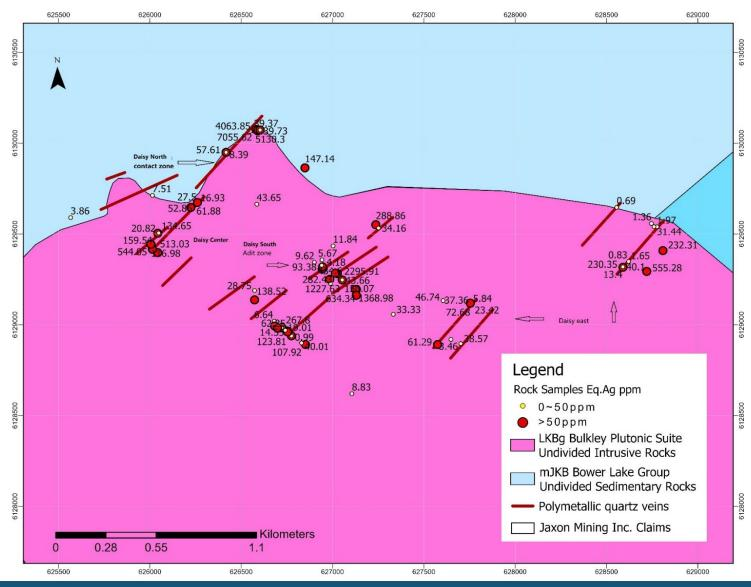


Daisy North Contact Zone: Fault/shear contact zone between granite and hornfelsed latite. Grab samples contain Ag @ 5301 g/t, Zn @ 37.85%, Pb @ 29.18%, Cu @ 3.35 %, and Sb @ 2.32% (EqAg @ 7055 g/t)

Daisy Centre Zone: Multiple sulfide quartz veins zone within granite – chip samples contain Ag @ 311 g/t, Au @ 2.71 g/t and Cu @ 0.29% (EqAg @ 544 g/t)

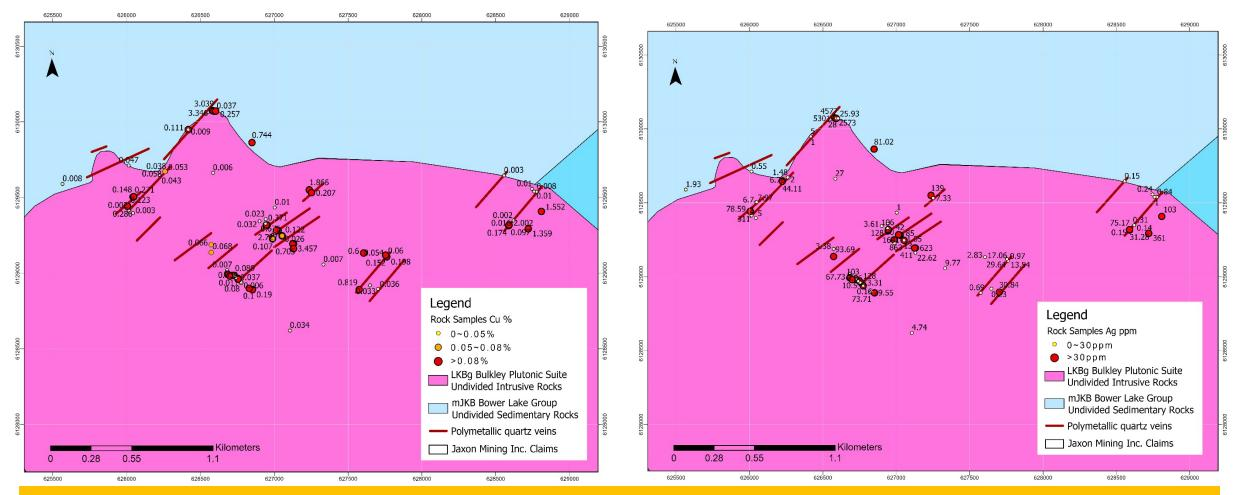
Daisy South Adit Zone, artisanal adits: Chip samples contain Ag @ 1640 g/t, Au @ 5.9 g/t, Cu @ 3.45% and Pb @ 6% (EqAg @ 2296 g/t)

Daisy East Zone: Sulfide quartz veins within altered Cu-Mo granite. Grab samples contain Cu @ 2%, Ag @ 230 g/t and Mo @ 0.1% (EqAg @ 555 g/t)



Netalzul Mountain – Extensive High-Grade Ag/Polymetallic Targets Defined by Rock Samples (Cu, Ag)

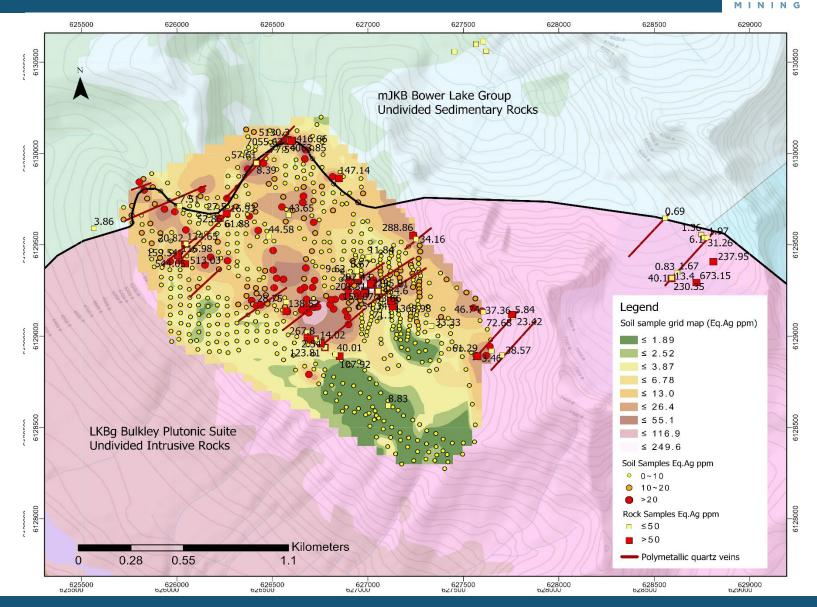




Multiple high-grade polymetallic sulfide quartz veins/shear zone targets with high grade Ag-Cu-Au-Pb-Zn-Mo-W-Sb outcrop rock samples

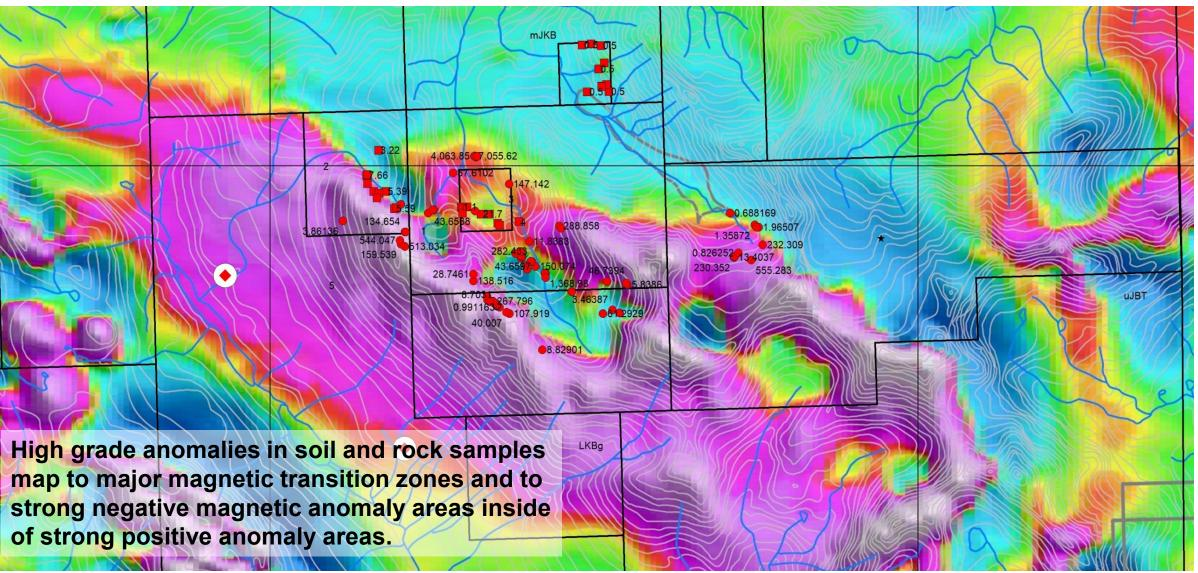
Converging Rock and Soil Sample Anomalies

- When projected on a plan map, the Ag, Cu, Au, Pb, Zn and Mo soil geochemical and rock sampling anomalies occupy a common area.
- 1) Daisy North Contact Zone
- 2) Daisy Center Zone
- 3) Daisy South Adit Zone
- 4) Daisy East Zone



JAXO

Jaxon's 2020 Rock and Soil Sampling Program overlain on HDI's 2012 Magnetic Survey Anomalies




JAXO

Daisy North Contact Zone Ag-Cu-Zn-Pb-(Sb-Mo-W) Mineralization



Fault/shear contact zone between hornfelsed latite and granite, extremely high-grade Ag polymetallic mineralization veins (zone up to 12m wide), Ag up to 5300 g/t, Zn @ 37.85%, Pb @ 29.18%, Cu @ 3.35%, and Sb @ 2.32% and extends up to 1000 m long; one soil sample Cu >1%



Daisy North Contact Zone Ag-Cu-Zn-Pb-Sb-(Mo-W) Mineralization



Multiple high grade sulfide and quartz veins in hornfelsed latite Low grade quartz veins in granite

Daisy North Contact Zone Ag-Cu-Zn-Pb-Sb-(Mo-W) Mineralization





TSX-V: JAX

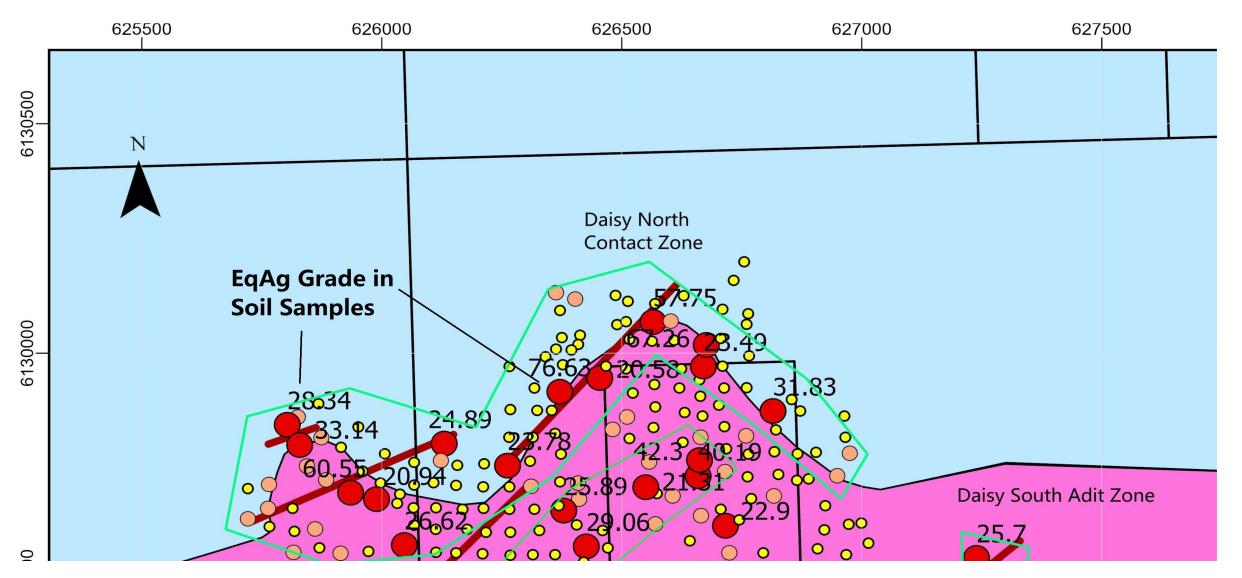
Old mining dump

Contact zone extension

15

Daisy North Contact Zone – Ag-Cu-Zn-Pb-Sb-(Mo-W) Mineralization Sample Details (EqAg)









- Historical artisanal mining adit/shaft, multiple sulfide quartz veins, 2 to 5 m wide, chip samples contain Ag up to @ 1641 g/t, Au @ 5.91 g/t and Cu @ 3.46%
- The highest Ag in soil anomaly is up to >100 g/t (Sample A0028584), accompanied by 8450 ppm Cu, 3.78 g/t Au and other polymetallic metals
- Typical low sulfidation (LS) Epithermal Mineralization
- Left: Old Adit #1
- Right: Old Adit#2



- A 2 metre channel sample from a sulfide quartz vein in the artisanal Adit #1 area with silver equivalent grade @ 745 g/t, including silver @ 486 g/t, gold @ 1.40 g/t and copper @ 1.40%
- Left: 2 m wide sulfide quartz vein outcrop
- Right: Part of channel sample

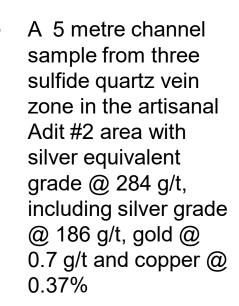
; in the artisanal adit 2 area contains gold equivalent grade up to 15.34 g/

ides gold grade up to 2.30 g/t, silver grade up to 620 g/t and copper grade up to 1.17%, lead

to 2.74% and antimony grade up to 0.89

81 a/





- Left: Top outcrop of Adit #2, chip samples with grades
- Right: Channel samples and their
 EqAg grades
 (channel not deep enough)



Up to 1000 m long and 300 m elevation difference from valley bottom to ridge top

Daisy South Adit Zone – multiple sulfide quartz veins zone (2 large quartz vein zones, Adit #1 and Adit #2 and other small veins), up to 1000 m long, 5-10 m wide each





Left: Sulfide quartz vein samples from Adit #1 portal area with gold grades up to 5.91 g/t, silver grades up to 623 g/t and copper grades up to 3.46%

Right: Sulfide quartz veins samples and outcrop from Adit #2 area with gold grades up to 3.96 g/t, silver grades up to 1641 g/t, copper grade of 2.73% and antimony grade of 2.25%





Sulfide quartz veins Sulfide quartz vein at the ridge top at the valley bottom

Daisy Centre Zone – Ag-Au-Cu (Sb) Mineralization





- Next to Daisy North
 Contact Zone, may be
 connected to each other
- Identified first by rock samples, then confirmed by soil samples
- Multiple sulfide quartz veins zone within granite, chip samples contain Ag @ 311 g/t, Au @ 2.71 g/t and Cu @ 0.29% (EqAg @ 544 g/t)
- Typical LS Epithermal Ag-Au-Cu (Sb) mineralization

Daisy Centre Zone – Ag-Au-Cu Mineralization





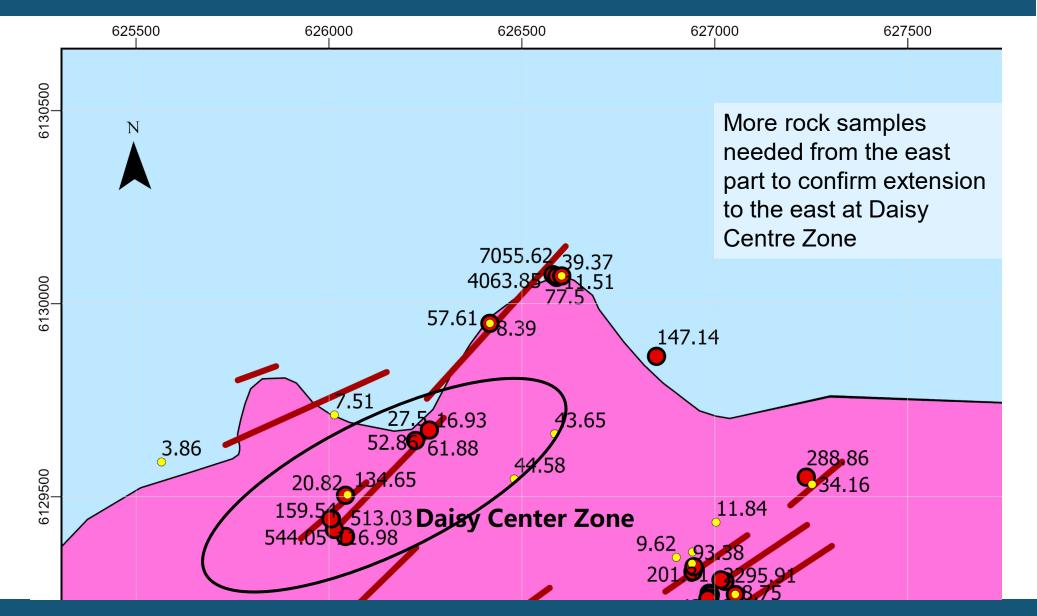
Quartz veins in fractured granite

Oxided sulfide quartz veins

Oxided sulfide quartz veins (see malachite)


Daisy Centre Zone – Ag-Au-Cu Mineralization





Daisy East Zone Cu-Ag-(Mo-Au) Quartz Veins and Porphyry Mineralization





Daisy East Zone Cu-Ag-Au Quartz Veins and Porphyry Mineralization






Low grade Cu-Ag granite porphyry with quartz vein discovered by rock samples and confirmed by soil samples (Cu @ 0.1-0.8%, Ag @ 10-50 g/t) at west end of Daisy East Zone

Daisy East Zone Cu-Ag-Au Quartz Veins and Porphyry Mineralization



East section, medium grade Cu-Ag-Au porphyry deposit with high-grade sulfide quartz veins and veins stockwork, clay alteration and strong magnetic, large altered contact zone QV grab samples: Au @ 1.21 g/t, Ag @ 361 g/t, Cu @ 1.359% QV chip samples: Cu @ 2.0%, Ag @ 75 g/t No soil samples yet



Daisy East Zone – Cu-Ag-Au Quartz Veins and Porphyry Mineralization – Extensive Hornfelsed Silicified Contact Zone



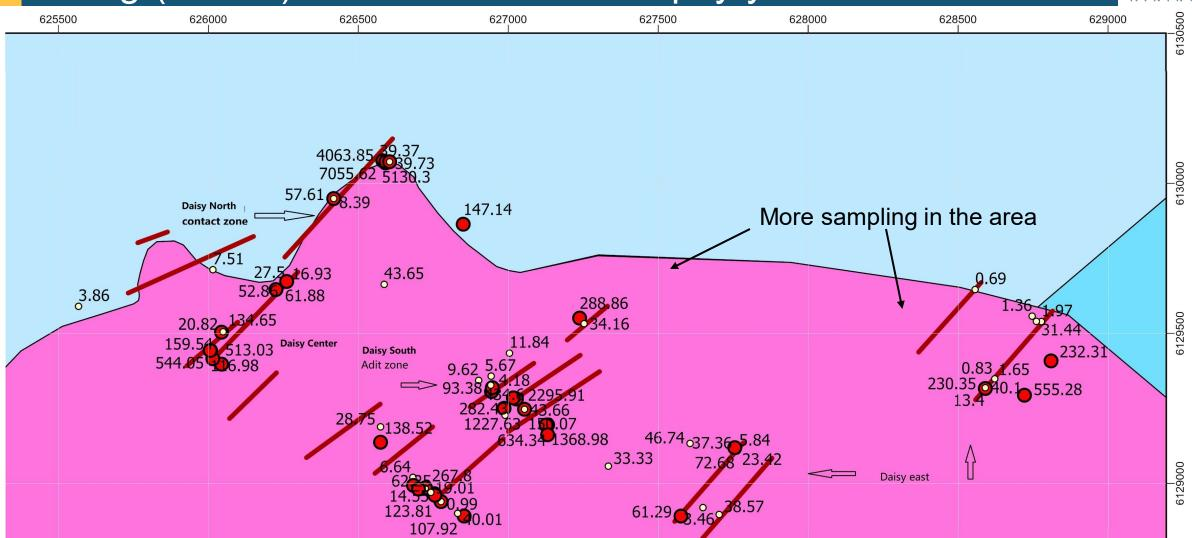




Need detailed prospecting and sampling work on the contact zone

Daisy East Zone Cu-Ag-(Mo-Au) Quartz Veins and Porphyry Mineralization



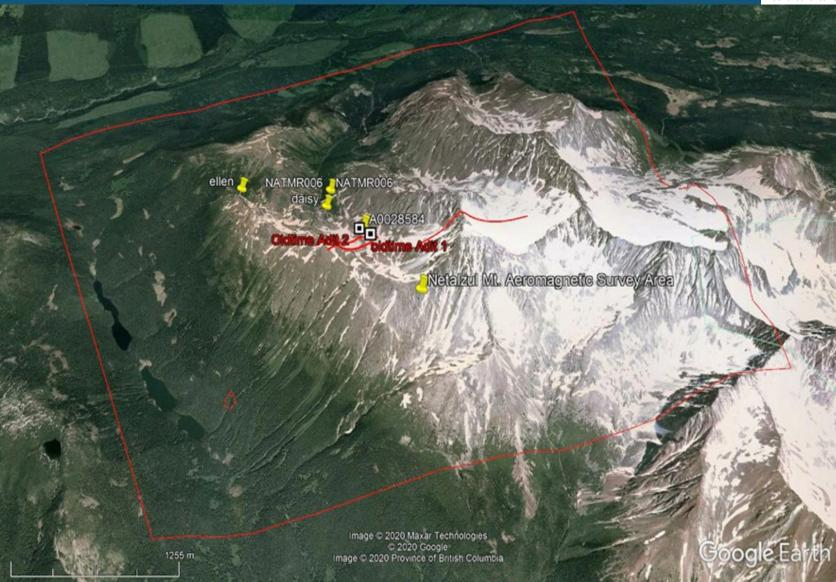


More surface rock sample and prospecting work will be conducted at the northeast contact zone in 2021

Netalzul Mountain – Current Works



- Completed 100 m spacing high resolution gradient magnetometer survey over 38 km² area at Netalzul Mt – Nov 9, 2020
- Data processing and study ongoing
- Ten granite, latite and sulfide quartz vein rock samples dating study – ongoing
- 12 sample petrographic study
 ongoing
- 100 (40) km², 20 cm resolution satellite image based topo mapping program to commence early Dec 2020
- Inclusion temperature study on the quartz veins – ongoing



Netalzul 2021 Phase One Drilling Program Targets

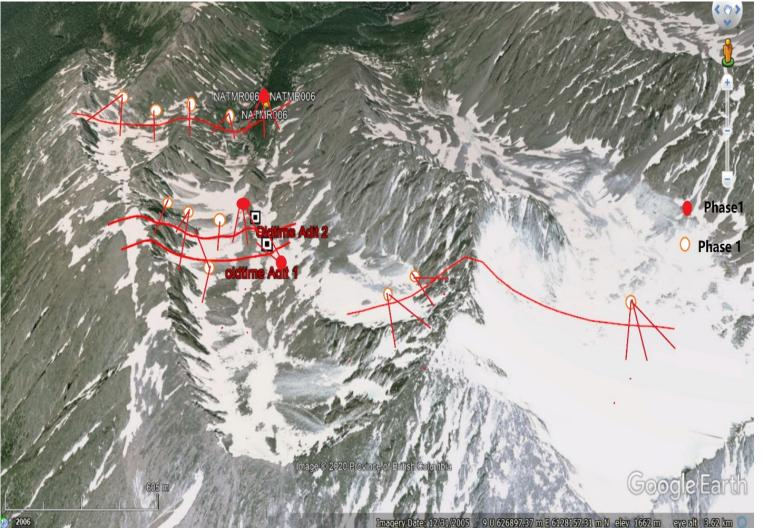




- 12-15 holes, 3500-4000 m
- 3-4 holes at Adit #1 zone for 1000 m, targeting at >2 m high-grade sulfide Ag-Cu-Au quartz vein at different angles and depths
- 5-6 holes at Adit #2 zone for 1500 m, targeting at 5 m wide high-grade sulfide Ag-Cu-Au quartz veins at different angles and depth
- 4-5 holes at Daisy North
 Contact Zone 1000 m,
 targeting at 12 m wide highgrade Ag-Cu-Pb-Zn veins and
 lower grade contact/shear
 zone at different angles and
 depth
- Other related works such as IP survey
- ~Budget~2.5 M CAD

Netalzul 2021 Phase Two Drilling Program Targets





- 28 holes totaling 8000 metres
- Four holes at Adit #1 zone for 1200 m targeting at >2 m wide high grade sulfide quartz veins west extension and depth
- Eight holes at Adit #2 zone for 2200 m targeting at up to 5 m wide multiple quartz veins zone west extension and depth
- Eight holes at Old Working Contact zone west extension (Daisy North) for 2200 m targeting at up to 12 m contact/fault shear mineralization zone
- Eight holes for 2400 m at Daisy East zone to test multiple sulfide quartz veins in the granite
- ~Total budget ~\$5.0M CAD

Setting – Late Cretaceous to Eocene Magmatism, Tectonics and Associated Deposits in Northern Cordillera



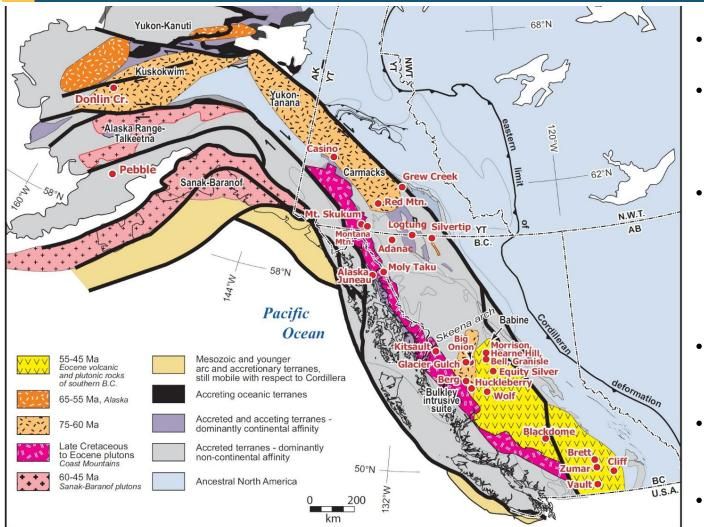


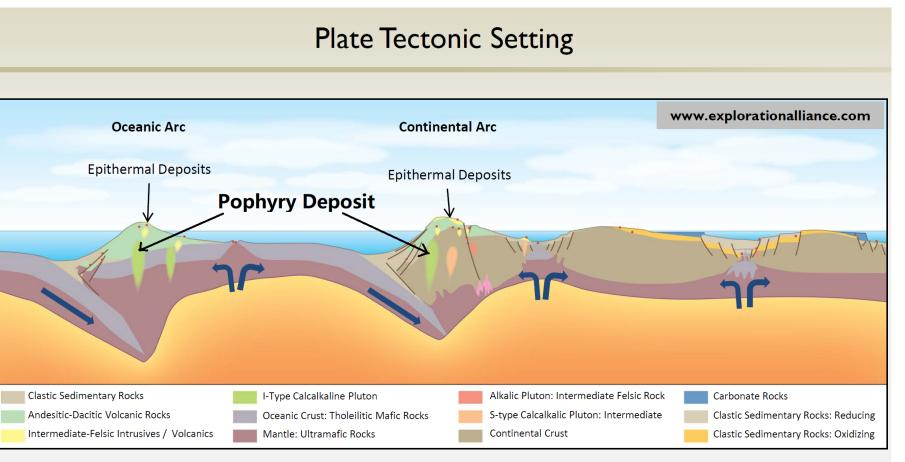
FIGURE 19. Late Cretaceous to Eocene magmatism, tectonics and associated deposits. Volcanic fields of Alaska from Moll-Stalcup (1994) and Hudson (1994). Volcanic fields in British Columbia from Massey et al. (2005). Deposit locations from Hart et al. (2002), Panteleyev (1991), Nokleberg et al. (1994), and BC MINFILE.

- Based on the Study by J. Nelson and M. Colpron in 2007
- Late Cretaceous to Eocene, plutonism shifted northeasterly into the Central Gneiss Belt (Skeena Arch area) and Southwestern Alaska area (figure at left, 75-60 Ma)
- Large deposits such as Donlin Creek epithermal gold deposit, Pebble Cu-Au-Mo deposit have been discovered in Alaska and Coffee, Casino deposits in Yukon; only relatively small deposits discovered in Skeena Arch area of BC such as Glacier Gulch, Big Onion
- Recent deep drilling results from Huckleberry Mine (>700 m) confirm the existence of deep Cu porphyry deposits in the Skeena Arch area of BC
- Huckleberry is an analogue and compares in age, lithology, alteration and structures with Jaxon's targets at Netalzul Mountain
- Netalzul Mountain presents Huckleberry type, larger, higher-grade, porphyry deposits

Constructional Stage of Subduction-Accretion Continental Arc

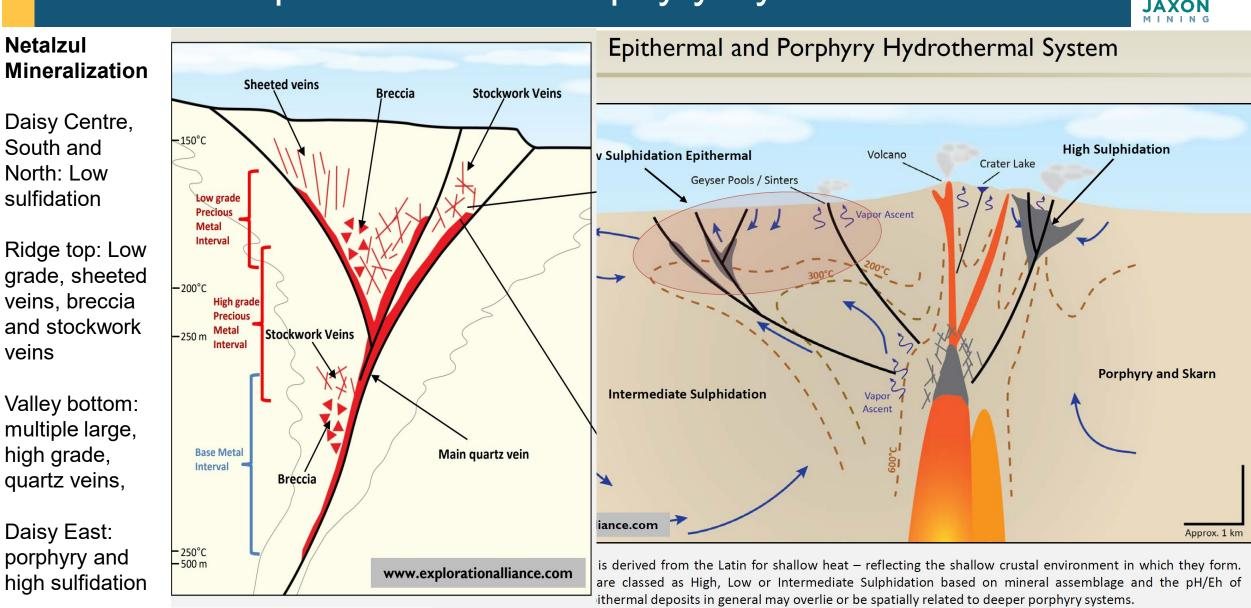


- Based on the 2009 study by F. P. Bierlein, D. I. Groves and P. A. Cawood, and C. Wilson and A. Tunningley in 2013
- Major porphyry Cu-Au-Mo deposits exhibit the clearest relationship to active subduction accretion processes like the Skeena Arch area in Late Cretaceous to Eocene
- Both LS and HS epithermal deposits are closely related to the porphyry deposits at depth
- The geological model at Netalzul indicates large systems with both epithermal and porphyry mineralization



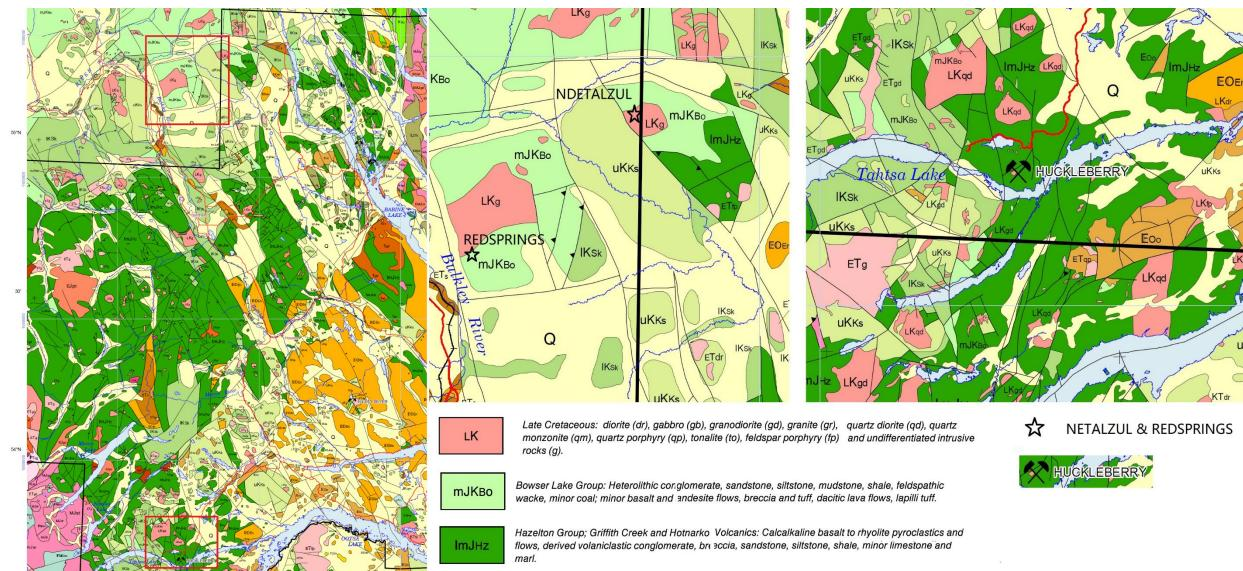
Cross-section through the Earths crust showing convergent plate boundaries where oceanic crust is subducted beneath oceanic crust (Ocean Arc setting) and continental crust (Continental Arc setting). Epithermal deposits form in these arc settings at depths of generally <500 metres to less commonly between 1 - 2 kilometres.

Netalzul – Epithermal and Porphyry System



Huckleberry and Hazelton Comparison

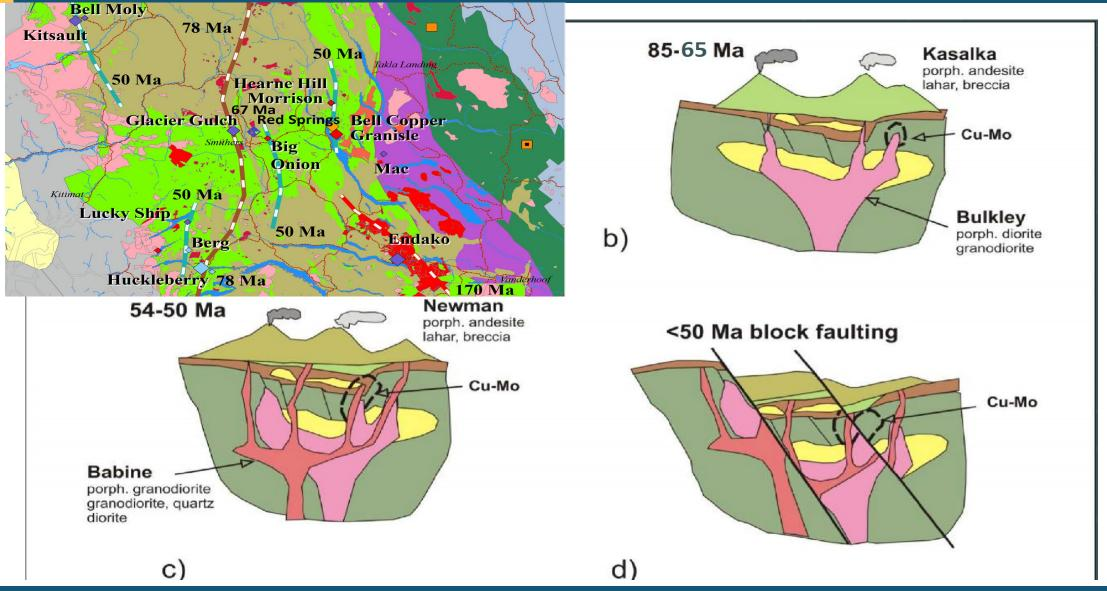




TSX-V : JAX

Late-Cret – Eocene Volcanic Magmatic Evolution Skeena Arch



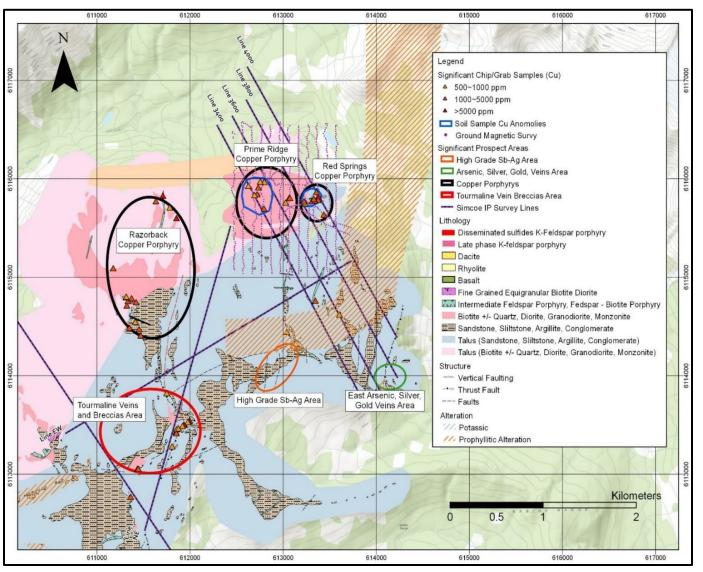


Red Springs – a Unique, Copper Rich Porphyry System



Red Springs is an active copper rich porphyry system with multiple large-scale porphyries that generated an anomalous and large, gold-bearing tourmaline breccia zone, with piping back to the porphyries

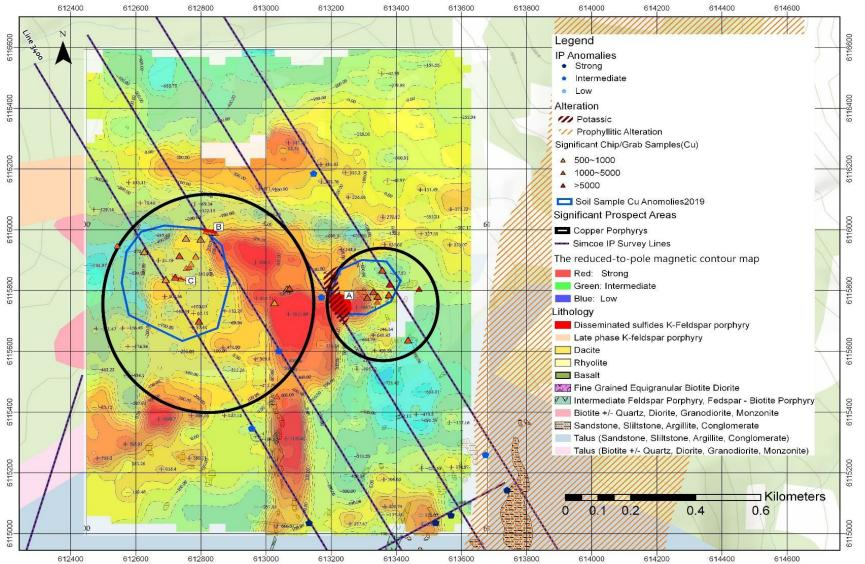
- With a well-developed, large porphyry style alteration zone (4x1 km)
- Marked by three Late Cretaceous Kfeldspar disseminated sulfide granodiorite outcrops
- Two areas with high-grade Cu in soil anomalies
- Tourmaline breccia zones/pipes (1 km² & 26 m thick) with high-grade gold-copper-cobalt (up to 8.20 g/t Au Eq)
- With high-grade massive sulphide and sulphosalt vein hosted (Ag-Sb-Au-Cu) instances



Red Springs – a Major Copper Porphyry System

Work Completed To Date

- 1050 m of diamond drilling
- Seven lines, total 31 km line IP survey
- 16 priority IP anomalies targets
- 2 km² ground magnetic survey at Primary Ridge target, with porphyritic magnetic signatures (MG low)
- 2 km² soil chemistrysampling at Primary Ridge with two strong Cu in soil anomalies
- 2 km² soil chemistry sampling and ground magnetic survey completed in August 2020 at Razorback target
- Approx 1200 rock samples collected
- Approx 30 km² mapped
- Petrographic analysis of 50 thin section samples
- Dating of rock samples indicates (Late Cretaceous 66-67 M in age)



Red Springs Drill Testing Primary Ridge Porphyry Target

tests a fault zone with sulfide quartz veinlets/stock in the

tests granodiorite porphyry dykes outcrops B and C

tests granodiorite porphyry dykes outcrops B and C

granodiorite

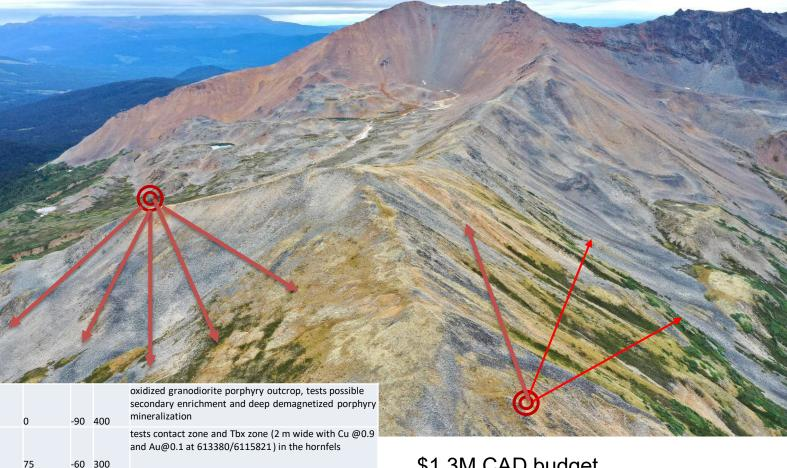
depth



Pad One

- Targets contact zone, alteration zone and deep porphyry intrusion
- Total ~1400 1500 m
- Five holes from dip angles -90 to -50 degrees and azimuth from 0 to 280

				State of the	A CONTRACTOR		F 10
Primary Ridge	Jax20-01	613235	6115756	1786			
					0	-90	400
Primary Ridge	Jax20-02	613235	6115756	1786			
					75	-60	300
Primary Ridge	Jax20-03	613235	6115756	1786			
					280	-50	300
Primary	Jax20-04	612752	6115971	1800			
Ridge					190	-50	400
Primary Ridge	Jax20-05	612752	6115971	1800			
Nuge					165	-70	400



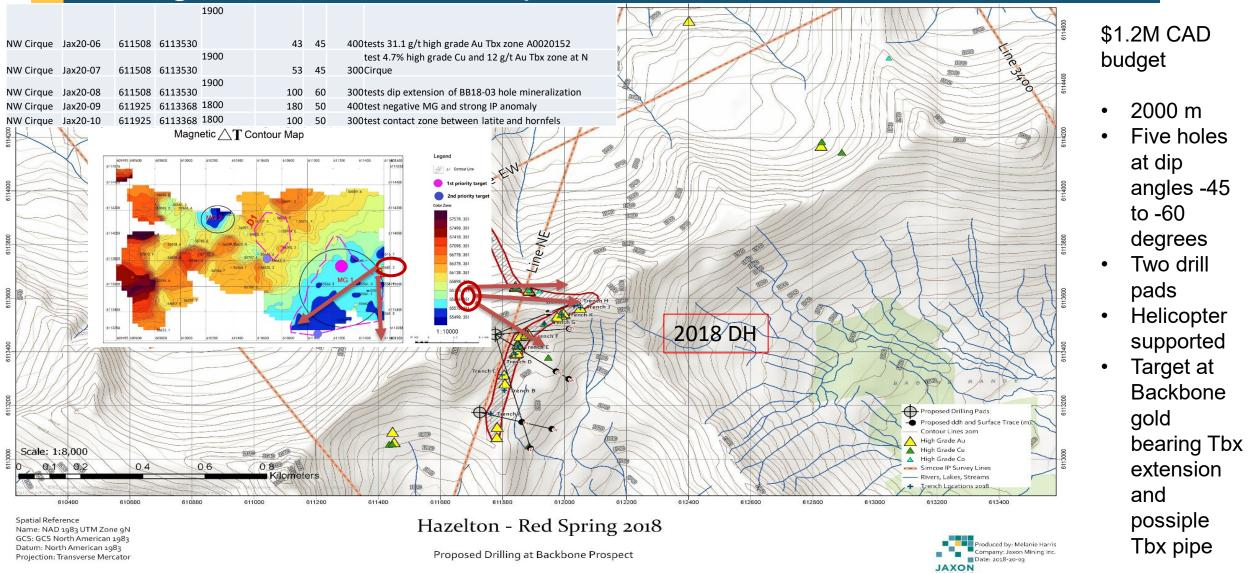
Pad Two

- Targets multiple porphyry dykes and deep porphyry intrusion
- Total 1000 m
 - Three holes from dip angles -50 to -70 degrees at azimuth from 165 to 190

- \$1.3M CAD budget
- 2500 m for 8 holes at dip angles -50 to -90 degrees
- Helicopter supported
- Camp supported

Red Springs Drilling Backbone/NW Cirque Tourmaline Breccia

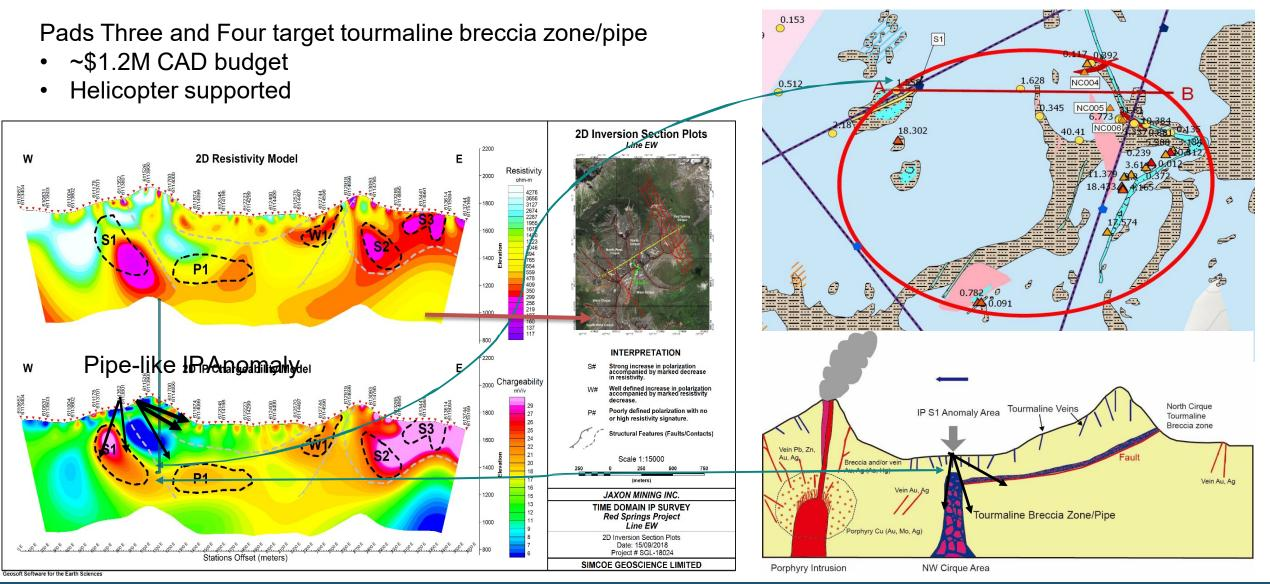




Path: CitUsers(mharris(Documents)ArcGIS(Projects(Backbone - Red Spring)Backbone - Red Spring.aprx

Red Springs Drill Testing North Cirque Tourmaline Breccia



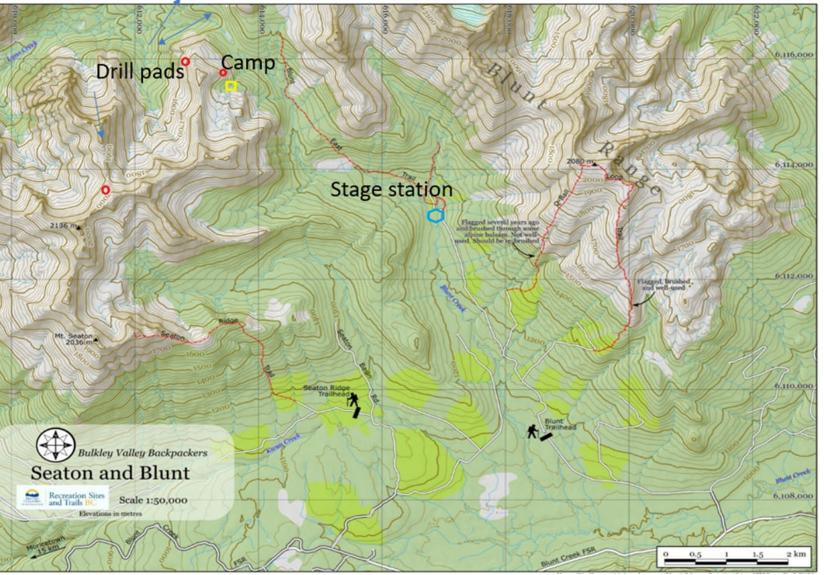


Red Springs 2021 Drilling Program



~\$2.5M CAD budget

- ~4000 m
- Four Drill pads
- Two targets at Primary Ridge
- One target at NW Cirque
- Drilling Camp at Red Springs and/or NW Cirque areas
- Staging station at nearby New Hazelton area



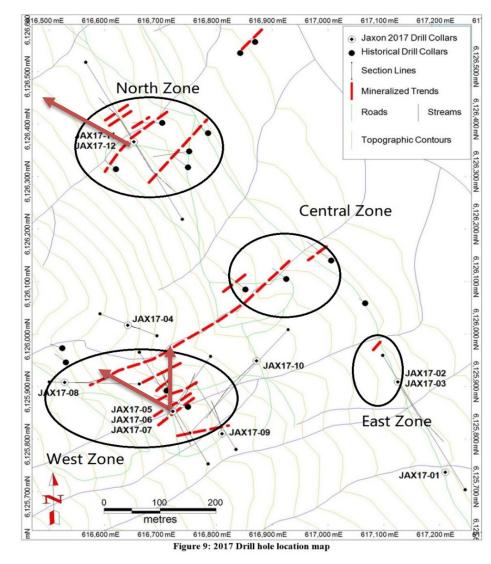
Max High-Grage Ag Polymetallic Mineralization



~\$1M CAD budget – surface sampling, mapping and petrology studies followed by a ~1000 metre drill test

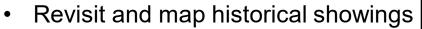
- JAX17-11 area: 300 metres 1 hole testing extension
- JAX17-7 area: 700 metres 3 holes testing deep target and extension



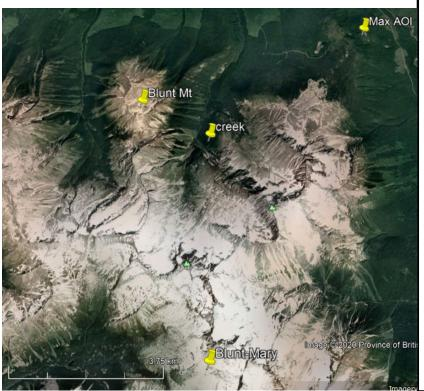


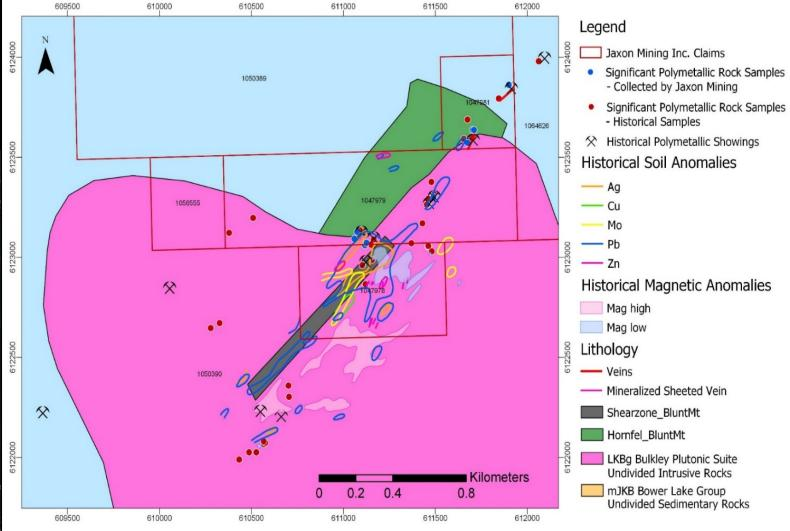
Blunt Mountain Epithermal and Porphyry System Exploration





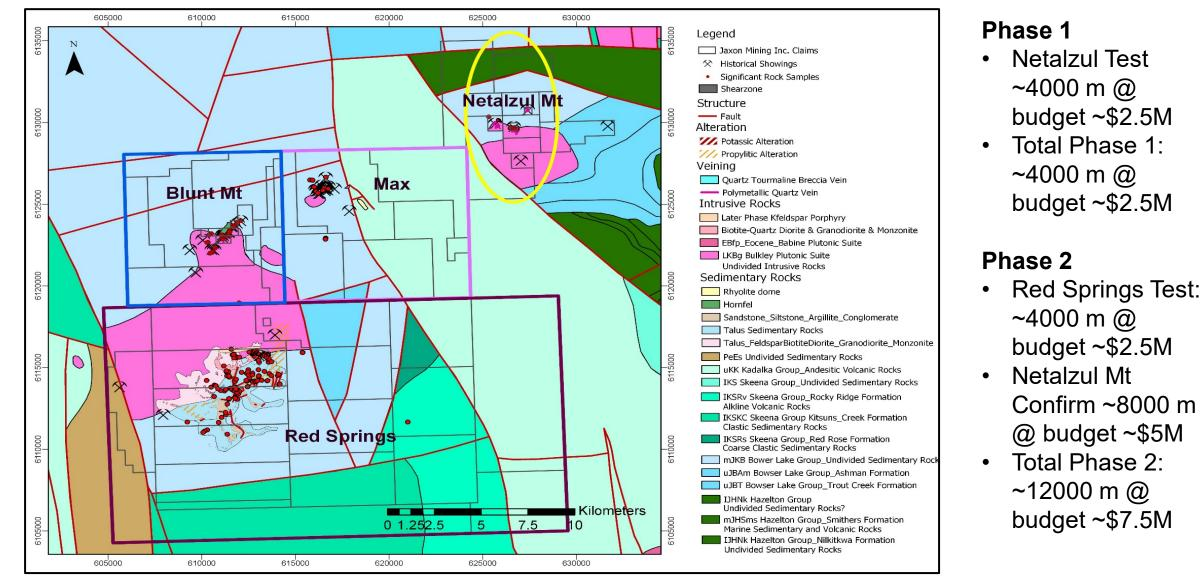
- Conduct rock and soil sampling
- Examine pyrite halo
- Integrate geophysical surveys
- ~\$0.5M CAD budget





Summary – Use of Funds 2021 Drilling Program





47

Netalzul Mountain and Red Springs Drilling Targets

- Ready to drill test two major targets Netalzul Mountain and Red Springs
- In discussions to raise ~\$2.5M to ~\$10.0M CAD
- At current share price, dilution is drastic
- Potential to deliver results with sufficient scope to attract serious support and accrete value back for all stakeholders:
 - ~\$1-2M CAD Hard Dollar Unit with one 2-year warrant struck at ~20% premium to share offering price
 - ~\$6-8M CAD Flow-Through Shares at ~25% premium to hard dollar share offering price



Shares Issued	125,951,684		.132
Warrants	16,703,000).126).12).114).108
Options	9,950,000).102).096).09).084
Fully Diluted	152,604,684).084).078).072).066
Last (Nov 27, 2020)	\$0.06).06).054).048).042
52 week high/low	\$0.135 / \$0.03).036).03).024
Cash Position CAD	\$637,000		I.2 M 800 k
Institutional Support – Strategic Investor	Zijin Global Asset Management Fund	Aller July July July July July July July July	400 k



Suite 1105 - 750 West Pender Street Vancouver, British Columbia, Canada V6C 2T8



John King Burns (604) 424-4488 jkb@jaxonmining.com